

Brechin City

Founded: 1906 (Merger of Brechin Harp JFC and Brechin Hearts JFC)

Capacity: 3,960 (Seated 1,519)

Address: Trinity Rd, Brechin, Angus, DD9 6BJ

Telephone: 01356 622 856

Fax: 01356 625 524

Pitch Size: 110 x 67 yards **Club Nickname:** The City

Year Ground Opened: 1900 (Brechin Harp)

Undersoil Heating: No

Shirt Sponsors: JJKS Estate, OWM

Kit Manufacturer: pendle

Website: www.brechincityfc.co.uk

Programme: £2



Colours





Home

History Facts & Records

Years at Today's Ground – 110 years

First Admitted to the Football League – 1923 (Founder Member Division Three)

First Official Floodlit Match – 1970

Highest Attendance – 8,122: vs Aberdeen Scottish FA Cup Round Two 3/02/1973

Highest Score for - 12-0 v Thornhill Scottish FA Cup Round Two 23/01/1926

Highest Against – 0-10 v Airdrienonians, Albion Rovers, Cowdenbeath Division Two 1937/38

Highest Scorer in a Season - 51 David Paris in 1948/49

Highest Scorer Overall - 131 Ian (Pink) Campbell 1977 - 85

Player with most First Team Appearances - 460 David Watt

Ground Guide

The Main Stand is overlooked by a church spire, whilst opposite a tall, well-tended hedge borders the entire length of the open side. Glebe Park is the only ground in Europe with a hedge surrounding its perimeter. This side has a small open terrace only a couple of steps high and there are a number of floodlight pylons running down the front of it.

The Main Stand is a small all seated covered stand, which straddles the half way line with a capacity of 290 and was built in 1981 to make the ground wider by two yards and replaced a similar looking wooden stand.



The Hedge End

At one end is the Cemetery End terrace, which is covered and has a number of supporting pillars they were going to build a stand at Cemetery End but constraints of the hedge and the dead at the back meant a new covered enclosure could only be built.

Opposite, is the latest addition to the ground, the smart looking Trinity Road Stand which was built in the early 1990's, it is a covered all seated stand, which seats nearly 1,228 spectators and it is unusual, in being setback some distance from the pitch and sits upon a raised bank. There is the Stables Bar which is good for a pre-match pint in Market Street as well as the Hotel and in Swan Street there is the Brechin Arms, the bottom of City Road there is the City Bar or at the old Rail Station there is the Park Arms on Park Road all are 10 minutes from the ground so just park up at the ground and use google maps to find them.



Cemetery End (Brechin City)

Driving Directions

Take the A90 from the South take the B966 Edzell and Brechin junction and take the first exit at the roundabout and straight on at the next into Trinity Road and follow it into Brechin and the ground is signposted on the left.

From the North take the A935 for Montrose and Arbroath and at the roundabout take the second exit onto the B966 Trinity Road and the ground is signposted on the left. By using these routes saves you going through Brechin Town centre and its quicker getting home.



Main Stand

Public Transport

Train to Montrose Railway Station and take the **5 or 30 Stagecoach East of Scotland bus** from Lower Hall Street which is a two minute walk from the station, to Somerfield Store in Brechin then it's a five minute walk to the ground just walk up the hill for 50 yards then turn right down the lane the ground is in front of you.



Trinity Stand

Train to **Dundee Railway Station** then walk over to the bus station and from Dundee Seagate Bus Station which is five minutes away from Dundee Railway Station then get the **20 Stagecoach** to East High Street Forfar (Royal Bank of Scotland) then wait ten minutes and get the **21A Stagecoach** to Trinity Road its 5 minute to the ground from the bus stop.

Admission

£13 for Adults £6 for everybody else

Brora Rangers

Founded: 1878

Capacity: 3,000 (200 Seated)

Address: Dudgeon Park, Dudgeon Park Road Brora Sutherland KW9 6QH

Telephone: 01408-621231
Pitch Size: 109 x 82 yards
Club Nickname: The Cattachs
Year Ground Opened: 1932





Take the M9/A9 to Brora as you enter the town take a right into Dudgeon Park Road and the ground is on the left.



Public Transport/Walking



Train from Inverness then take the X99 Stagecoach Highlands from Stance 1 in Inverness Bus Station then walk on to the North Brae in Brora and turn left walk over the bridge and follow the A9 down to the Police Station then take a left the ground is 20 yards on the left where they had a very good social club all welcome and friendly.



Admission

£9 Adults £5 for all others

Buckie Thistle

Founded: 1889

Capacity: 5000 (400 Seated)

Address: Victoria Park, Midmar Street, Buckie AB56 1BJ

Telephone: 01542 831454
Pitch Size: 109 x 73 yards
Club Nickname: The Jags
Year Ground Opened: 1919

Driving Direction



Take the M90/A90 to just outside of Montrose then take a left for the B974 then at the end take a right at the end then first right for Banchory and at the crossroads go straight on and after just over a mile turn left at the two cottages take a left and at the end take a right for Banchory B974 and at the AA box take a left onto the old Military Road and do a left right at the Fueghside Inn to keep on the Old Military Road.



Jock

At the Potrach Hotel take a right and cross the bridge and follow the road left onto the A93 and after three miles take a right for the Craigiver Castle and continue the end a then take a left at the end a join the A980 then at the end do a right and left to stay on the A980 and then left onto the A940 then at the roundabout take the first exit onto the A96 and after a mile take a right onto the A98 for Buckie and at Slorach take a right then after 800 yards take a left and go straight on through the roundabout and at the playgroup take a left into Mildmar Road the ground and then take a right and the ground is on the left.



Public Transport/Walking



Train to Keith then walk out to the bus stop and take the Stagecoach Highlands 309 to Brodie Avenue on Milton Drive in Buckie walk to the end of the drive then take a left walk down to the

Well Road turn right walk past the British Legion then walk down and take a left at the school and the ground is about 100 yards up the street the ground is on the left.

Admission

£10 Adults £5 for all others

Clachnacuddin

Founded: 1886

Capacity: 3,000 (160 Seated)

Address: Grant Street Park Wyvis Place Inverness IV3 6DR

Telephone:

Pitch Size: 103 x 80 yards Club Nickname: Lillywhites Year Ground Opened: 1887

Driving Direction



Take M9/A9 to the roundabout ousted the Caley thistle Stadium then take the first left into Logman Road and follow the signs for the town centre and at town centre roundabout (beside River Ness), take third exit into Waterloo Place which becomes Waterloo Bridge and then Grant Street and the ground is straight ahead, at the end of Grant Street.



Public Transport/Walking

₹

Train to Inverness walk out on to Academy Street and turn right and walk down to the roundabout take the second left into Waterloo Place walk down to the river then carry on over the bridge into Grant Street walk down to the Orchid Bar where you take a slight right and follow this road down just before the railway bridge take a left the ground is on the right 20 yards up the road nice social club on the ground all very welcome.



Admission

£10 Adults £5 for all others

Deveronvale

Founded: 1938

Capacity: 3,800 (430 Seats)

Address: Princess Royal Park, 56 Airlie Gardens, Banff, Scotland, AB45 1AD

Telephone: 01261 818489 **Pitch Size:** 110 x 84 yards **Club Nickname:** Vale

Year Ground Opened: 1920 (Banff Rovers)

Driving Direction

Take the M90/A90 to Bridge of Dee and at the Haverster roundabout take the first exit and at the next go straight on at the next three roundabouts and at the fourth take the first exit onto the A96 at the Esso roundabout and follow the A96 but don't enter Inverurie by first roundabout but continue along A96 to second roundabout and take fourth exit, follow this road to next roundabout, take second exit into Burghmuir Drive (Morrisons petrol station on your left) and go straight on at the next roundabout.

Then continue down the B9001 then at the white farm take a right for Turriff and at the end do a left and right onto the A947 and take the too Banff Basin then take a left across the bridge the ground is on the right .



Public Transport/Walking



Train to Aberdeen then the 305 Stagecoach Bluebird bus to Water Lane in Banff then it's a 1 minute walk down to the ground.



Admission

£10 Adults £5 for all others

Formartine United

Founded: 1948

Capacity: 2,000 (250 Seated)

Address: North Lodge Park, Pitmedden Aberdeenshire AB45 7PA

Telephone: 01651 843266

Pitch Size: 111 x 86 yards **Club Nickname:** United

Year Ground Opened: 1947 (Pitmedden FC)



Driving Direction



Take the M90/A90 to Bridge of Dee and at the Haverster roundabout take the first exit and at the next go straight on at the next three roundabouts and at the fourth roundabout go straight on to keep on the A90.

Continue on till you get to the Aberdeen Exhibition Centre at this roundabout take the first exit and continue to Ellon roundabout there take the first exit for Pitmedden as you enter the village take a left at Sunflower Garden signposted for Pitmedden Gardens and at the cross roads take a right for Ellon and castle trail the ground is on the right they have a small parking area behind the goals.



Public Transport/Walking



Train to Aberdeen the walk over to Stance 7 and take the 290 Stagecoach bluebird to Pitmedden with the Pitmedden bar on your left turn off right towards Oldmeldrum and then continue past the village boundary and the ground is visible on your right side about 600 metres further on.

Admission

£9 Adults £4 for all others

Forres Mechanics

Founded: 1884

Capacity: 1,500 (420 Seats)

Address: Mosset Park, Lea Road Forres, IV36 1AU

Telephone: 01309 675096 Pitch Size: 110 x 80 yards Club Nickname: Cans Cans Year Ground Opened: 1884



Ian McInty

Driving Direction



Take the M90/A90 to Bridge of Dee and at the Haverster roundabout take the first exit and at the next go straight on at the next three roundabouts and at the fourth take the first exit onto the A96 at the Esso roundabout and follow the A96 to Forres take the second exit for Forres go down market Street and just before the roundabout take a left into Invererne Road and just before the end cross the bridge on the right and then do a first left into Lea Road and the ground is 100 yards in front of you.



Jock

Public Transport/Walking



Train to Forres walk down on to the A96 and walk the grass banking and take the first right into Market Street this is a busy road so be careful crossing. Walk up market to near the end just before the roundabout take a left into Invererne Street past the Distillery (burp hic) cross over the bridge then take a left and walk down Lea Road the ground is at the bottom of the road beside the A96.

Admission

£9 Adults £4 for all others

Fort William

Founded: 1972

Capacity: 4,000 (150 Seated)

Address: Claggan Park, Claggan Road, Fort William PH33 6PG

Telephone: 01397 698003 **Pitch Size:** 102 x 80 yards **Club Nickname:** Fort

Year Ground Opened: 1880 (Alba Shinty Club)



Driving Direction

South East

Take the M9/A9 to Mc Dermaid Park on the Perth by Pass then take the first exit onto the Crieff Road and follow to Lochearnhead there take a right to Crianlarich and at the roundabout take the second exit onto the A82 to Fort William and at the roundabout outside the railway station take the second exit onto Bedford Road cross the Ness Bridge before taking the first right down Claggan Road and then take a right down Achintee Road where, after 150 yards on the left hand side, Claggan Park can be found.



Falk P

South West

Take the M74 to Junction 22 and merge onto the M8 to Erskine Bridge then join the M898 and cross the bridge and then take a right a join the A82 and follow the signs for Fort William and at the roundabout outside the railway station take the second exit onto Bedford Road cross the Ness Bridge before taking the first right down Claggan Road and then take a right down Achintee Road where, after 150 yards on the left hand side, Claggan Park can be found.



Falk P

North

From Inverness take the A82 through Spean Bridge to Fort William and just before the ness bridge take a left down Claggan Road and then take a right down Achintee Road where, after 150 yards on the left hand side, Claggan Park can be found.



Falk P

Public Transport/Walking



Train to Fort William Railway Station from the station it's an 18 minute walk to the ground. Walk out of the station on to Belford Road turn left walk past the hospital and continue down the road past the church down to the mini roundabout take a left over the bridge and take the first right walk through and industrial area and walk down by the river just before Spar shop take a right and follow this road round to the ground the club share it with the local Shinty club.



Falk P



From the north go to Inverness Railway Station then walk over to Inverness bus station and take the 19 Stagecoach Highland or 919 Citylink to Fort William bus station and it's a ten minute walk to the ground on to Belford Road turn left walk past the hospital and continue

down the road past the church down to the mini roundabout take a left over the bridge and take the first right walk through and industrial area and walk down by the river just before Spar shop take a right and follow this road round to the ground the club share it with the local Shinty club.

Admission

£9 Adults £4 for all others

Fraserburgh

Founded: 1910

Capacity: 2,500 (450 Seated)

Address: Bellsea Park, Seaforth Street, Fraserburgh AB43 9BB

Telephone: 01346 518444 **Pitch Size:** 102 x 80 yards **Club Nickname:** The Broch

Year Ground Opened: 1900 (Fraserburgh United FC)

Driving Direction



Take the M90/A90 to Bridge of Dee and at the Haverster roundabout take the first exit and at the next go straight on at the next three roundabouts and at the fourth roundabout go straight on to keep on the A90.

Continue on till you get to the Aberdeen Exhibition Centre at this roundabout take the first exit and continue on the A90 to the Toll of Birness there take the right fork onto the A952 and rejoin the A90 near Lonmany by taking a left then follow it to Fraserburgh and at the first roundabout take the third exit down South Harbour Road and straight on at the next roundabout and at the Art Centre take a left for the Town Centre onto Station Brae then left for the ground which is in front of you and park at the leisure centre.



Public Transport/Walking



Train to Aberdeen then take the 67 Stagecoach Bluebird to Fraserburgh the bus passes the ground and all you have to do is walk across the road. The clubs social club is the Crown Bar 45 Broad Street in the town.



Admission

£10 Adults £5 for all others

Huntly

Founded: 1928

Capacity: 3,500 (270 Seated)

Address: Christie Park, East Park Street Huntly, Aberdeenshire AB54 8JE

Telephone: 01466 796 548
Pitch Size: 103 x 80 yards
Club Nickname: Black & Golds
Year Ground Opened: 1928



South

Take the M90/A90 to Bridge of Dee and at the Haverster roundabout take the first exit and at the next go straight on at the next three roundabouts and at the fourth take the first exit onto the A96 at the Esso roundabout and follow the A96 to Huntly take the first right after the Petrol Station on Aberdeen Road then the road goes right and becomes Bogie Road just after the railway station and take a left and then after a few yards take the first right up the slight gradient of old mill road then take the first right then the first left this will take you on East Park Street the ground is about 100 yards down the road.



West

Take the A96 to Asda in Huntly at the roundabout take the first exit into George V Avenue which then becomes Gordon Street, and at the cross go straight on into Castle Street and take second right(with Gordon Schools straight ahead) turn right into East Park Street and the ground is on the left after 20 yards



Public Transport/Walking

Train to Huntly then walk out on to Bogie Street and take a left and then after a few yards take the first right up the slight gradient of old mill road then take the first right then the first left this will take you on East Park Street the ground is about 100 yards down the road and the club have a nice social club at the ground.

Admission

£9 Adults Stand £8 for other parts of the ground £4 for all others

Inverurie Loco Works

Founded: 1903 Capacity: 2,400

Address: Harlaw Park, Harlaw Road, Inverurie Aberdeenshire AB51 4SG

Telephone: 01467 622168
Pitch Size: 102 x 80 yards
Club Nickname: The Locos
Year Ground Opened: 1902

Driving Direction



Take the M90/A90 to Bridge of Dee and at the Haverster roundabout take the first exit and at the next go straight on at the next three roundabouts and at the fourth take the first exit onto the A96 at the Esso roundabout and follow the A96 but don't enter Inverurie by first roundabout but continue along A96 to second roundabout and take third exit, follow this road to next roundabout, take second exit into Burghmuir Drive (Morrisons petrol station on your left) and then continue along this road until the next roundabout, and continue straight on, follow this road short distance and then take first right at the Indoor Bowling club, onto Harlaw Road. 600 yards along this road, turn left into Harlaw Drive and the Loco Works' ground is on your left.



Public Transport/Walking

Train to Inverurie walk up Station Road, then on to Burns Lane and take a right, walk through the shops and take the second right into Constitutional Road at the Post Office walk up to the roundabout at Tesco go straight on up the small hill the ground is on the right about 400 yards up the road.



Admission

£10 Adults £5 for all others

Keith

Founded: 1910

Capacity: 4,000 (370 Seated)

Address: Kynoch Park, Balloch Road Keith AB55 5EN

Telephone: 01542 882629

Fax: 01542 882631

Pitch Size: 107 x 80 yards Club Nickname: Maroons Year Ground Opened: 1924

Driving Direction



South

Take the M90/A90 to Bridge of Dee and at the Haverster roundabout take the first exit and at the next go straight on at the next three roundabouts and at the fourth take the first exit onto the A96 at the Esso roundabout and follow the A96 to Keith and just before Premier Newsagents take a right into Bridge Street then first left in Balloch Road and the ground is 200 yards on the right.

West

Take the A96 to Keith from Inverness Continue through the first part of Keith, crossing over the River Isla, past Keith Town Station then you will pass three churches and continue along Moss Street after passing Union Terrace on the left, take any of the turnings on the left as they all lead to Balloch Road and then turning right, Kynoch Park should be visible on the left side of Balloch Road.



Public Transport/Walking

<u>**≹**</u>

Train to Keith walk down Station Path and turn left on to Seafield Avenue follow this down to the end past Strathisla Distillery and take a slight left into Church Street follow the road round at the garage till you get to a white bungalow take a left and walk up the lane then turn right the ground is 20 yards on the left. Very good social Club Highland hospitality need I say more.



Admission

£10 Adults £5 for all others

Lossiemouth

Founded: 1945

Capacity: 3,250 (250 Seated)

Address: Grant Park, Kellas Avenue, Lossiemouth, IV31 6JG

Telephone: 01343 813717 **Pitch Size:** 101 x 80 yards **Club Nickname:** The Coasters **Year Ground Opened:** 1945



Driving Direction



South

Take the A9 to Inverness and at the Caledonian Roundabout take the third exit onto the A96 and take it to Elgin Town hall and at the roundabout take the first exit onto the A941 and as you enter the town you will see Sunnybank Park on your left then take a second right into Moss Road the park your car 200 yards down the round and walk across the green to the ground.



East

Take the M90/A90 to Bridge of Dee and at the Haverster roundabout take the first exit and at the next go straight on at the next three roundabouts and at the fourth take the first exit onto the A96 at the Esso roundabout and follow the A96 to just past Lhanbryne at the white

cottages then take a right on to the B9103 which take you to Lossiemouth and then at Sunnybank Park in front of you take a right and then second right into Moss Road the park your car 200 yards down the round and walk across the green to the ground.



Public Transport/Walking



Train to Elgin then walk out and take the 33 A or 33C Stagecoach Bluebirds to Moss Road in Lossiemouth and then then take a right and then after 200 yards take a right across the green to the ground.

Admission

£10 Adults £5 for all others

Nairn County

Founded: 1914

Capacity: 2,250 (250 Seated)

Address: Station Park, Balblair Road, Nairn, Highland IV12 5LT

Telephone - 01667 454298 **Pitch Size:** 102 x 80 yards

Club Nickname: The Wee County Year Ground Opened: 1918

Driving Direction

East

Take the M90/A90 to Bridge of Dee and at the Haverster roundabout take the first exit and at the next go straight on at the next three roundabouts and at the fourth take the first exit onto the A96 at the Esso roundabout and follow the A96 to Nairn and after the river bridge take a left into Waverley Road and follow it past the railway station and after the railway bridge take a left and the ground is 100 yards on the left.



South

Take the A9 to Inverness and at the Caledonian Roundabout take the third exit onto the A96 and take it to Nairn and just before the bridge take a right and follow the road to after the railway bridge then take a left and the ground is on the left after about 100 yards.



Public Transport/Walking



Train to Nairn Railway Station then turn right out of the station and the ground is 120 yards up the road first left after the railway bridge

Admission

£9 Adults £4 for all others

Rothes

Founded: 1901 (Rothes Victoria) Capacity: 2,800 (130 Seated)

Address Mackessack Park, Station Street, Rothes, AB38 7AZ

Telephone - 01340 831348 **Pitch Size:** 101 x 82 yards **Club Nickname:** Tangerines

Year Ground Opened: 1901 (Rothes Victoria)

Driving Direction



South West

Take the A9 to Aviemore then take it to just outside Granton on Spey at the roundabout take the second exit to stay on the A95 and then at Spey Bridge roundabout take the third exit and continue to Rothes and just before the Glen Grant roundabout take a right and the ground is 100 yards on the right



South East

Take the M90/A90 to Bridge of Dee and at the Haverster roundabout take the first exit and at the next go straight on at the next three roundabouts and at the fourth take the first exit onto the A96 at the Esso roundabout and follow the A96 to Keith and just past Keith Town Railway Station take a left onto the A95 for Glen Grant Distillery.

Then continue along the A95 till the crossroads go straight on till the end and take a left for Rothes and Glen Grant Distillery and at Glen Grant distillery roundabout go straight on then first left and the ground is 100 yards on the right.

Public Transport/Walking



Train to Elgin then take the 36 Stagecoach Bluebird for Dufftown to the Social Club Seafield Square Rothes walk past the library take the right and walk down Station Street walk down to the end cross over the bridge and take a left up the lane and you will see the ground take a right over the bridge then walk down the lane to the ground.

Admission

£9 Adults £4 for all others

Strathspey Thistle

Founded: 1993

Capacity: 1,600 (150 Seated)

Address: Seafield Park, Heathfield Road, Grantown on Spey PH26 3HY


Telephone: 07508454980 Pitch Size: 100x 78 yards Club Nickname: The Jaggies Year Ground Opened: 1993





South West

Take the A9 to Aviemore then take it to just outside Granton on Spey at the roundabout take the second exit and Spey Bridge take the first exit for the A939 which passes through Grantown-on-Spey and at the Golf Course on South Road take a left into Golf Course Road and at the end of the road will turn left where you will find Seafield Park.



South East

Take the M90/A90 to Bridge of Dee and at the Haverster roundabout take the first exit and at the next go straight on at the next three roundabouts and at the fourth take the first exit onto the A96 at the Esso roundabout and follow the A96 to Huntly.

Just after Tesco then take a left onto the A920 to Dufftown then take a left then take the B975 Whisky Trail road then take a right at the Distillery then after just over a mile take a left for Bluehill Quarry then at the end take a left onto the A95 to Spey Bridge and at the roundabout go straight on and at the Golf Course on South Road take a left into Golf Course Road and at the end of the road will turn left where you will find Seafield Park.

Public Transport/Walking



Train to Aviemore and take the 34 Stagecoach Highlands to Grantown on Spey this bus runs every hour, take it to the Garth Hotel in Grantown on Spey take the first right and walk up to the end of Market Road you will see the ground on the left take the middle road up to the ground.

Admission

£9 Adults £4 for all others

Turriff United

Founded: 1954

Capacity: 2,200 (240 Seats)

Address: The Haughs, Station Road, Turriff AB53 4ER

Telephone: 018885 63486

Pitch Size: 102 x 81 yards

Club Nickname: Turra or United

Year Ground Opened: 1954



Driving Direction

Take the M90/A90 to Bridge of Dee and at the Haverster roundabout take the first exit and at the next go straight on at the next three roundabouts and at the fourth take the first exit onto the A96 at the Esso roundabout and follow the A96 but don't enter Inverurie by first roundabout but continue along A96 to second roundabout and take fourth exit, follow this road to next roundabout, take second exit into Burghmuir Drive (Morrisons petrol station on your left) and go straight on at the next roundabout.

Then continue down the B9001 then at the white farm take a right for Turriff and at the end do a left and right onto the A947 and the ground is on the right after crossing the bridge.



Public Transport/Walking



Train to Aberdeen then walk over to the bus station and take the Stagecoach North Scotland

35 Stance 4 for Elgin to the ground which is on the left.

Admission

£9 Adults £4 for all others

Wick Academy

Founded: 1893

Capacity: 2,412 (300 Seated

Address: Harmsworth Park, South Road, Wick KW1 5NH

Telephone: 01955 602446 **Pitch Size**: 106 x 74 yards **Club Nickname**: The Scorries **Year Ground Opened**: 1890

Driving Direction



Take the A9/M9 to Latherton and then take a right onto the A99 and the ground is on the right as you enter the town.



Public Transport/Walking

₹

Train to Wick it's a 13 minute walk to the ground. Walk out of the station past the police station and take a left into Thurso Street just before the shell Garage take a right into Francis Street and walk past the Queens Hotel it changes its name to South Road the ground is on your left just past the Clachan Guest House you must be in Inverness on the Saturday morning.





If you miss the train then the Alternative is the Stagecoach Highlands X99 for Scrabster which leaves Inverness Bus Station Stance 1 and leaves at 9.30am which takes you to the War Memorial in Dunbeth then walk a few yards and then take a left up Neil Gunn Road and at the end cross the road and walk up to the bus stop and take the X97 to Wick it drops you outside the ground.

Admission

£9 Adults £4 for all others

North Caledonian League

Alness United

Founded: 2011 Capacity: 1,200

Ground Address: Dalmore Park, High Street, Alness IV17 0UY

Pitch Size: 100 x 85 Club Nickname: United Year Ground Opened: 2010

Driving Direction

Take the M9/A9 past Inverness till you reach Dalmore junction take the B817 signed for Invergordon and Alness and Dalmore Distillery and at the mini roundabout outside Lidel take

a left for Alness and at Morrisons take a left for Alness Academy and just before the Academy the ground is on the left.



Public Transport & Walking



You can take the train Inverness and then walk over to the bus station and take the 12.30 am Stagecoach X25 to the bank of Scotland in Alness then walk down to perins then turn left and walk up Station Road then cross the bridge and then turn left and walk down academy road and the ground is on the left.

The alternative is to take the 14.00hrs from Inverness going to Wick and get off at Alness if it's a 3.00pm kick or the bus if it's a 2.00pm kick off the railway station is two minutes from the ground by crossing the railway bridge and turning left its 20 yards across the car park.

It 25 bus back from Alness at 16.26 or 17.26hrs for Inverness depending on kick off

Admission

Adults £5 All others £2

Programme

£2

Bonar Bridge

Ground: Telephone: Nickname:

Ground Capacity:

Founded:

Pitch Size: 100 x 68 yards

Undersoil Heating: No

Shirt Sponsors: Kit Manufacturer:

First Kit: Shirts, Shorts and socks **Away Kit**: Shirts Shorts Socks

Website: www. Programme: £2



Golspie Sutherland

Founded: 1877 Capacity: 1,400

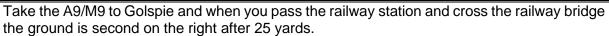
Address: King George V playing Fields, Alistair Road, Golspie KW10 6SW

Pitch Size: 100x 90 yards **Club Nickname:** Spie

Year Ground Opened: 1878



Driving Direction





Public Transport/Walking

₹

Train to Golspie Railway Station it's a five minute walk to the ground. Come out of the station turn right and walk down station road after the bend walk across the playground and you it's best to take the bus there and train back.



The Alternative is to take the [X99] from Stance 1 at 12.20 in Inverness Bus Station then all you do is walk back and the ground is beside the play park

Admission

Adults £5 All others £2

Programme

£2

Halkirk United

Founded: 1993 Capacity: 1,400

Address: Morrison Park Bridge Street, Halkirk, KW12 6XF

Pitch Size: 100x 90 yards Club Nickname: United Year Ground Opened: 2013

Driving Direction



Take the M9/A9 to Latherton then take a left to stay on the A9 and just before Bannerton Farm take a left and at the end of the road take a right and head down Bridge Street and carry on through the village, over Halkirk Bridge and the ground is on the right after 100 yards.



Public Transport/Walking



From Inverness take the Stagecoach Highlands X99 from Stance 1 to the Mace shop in Halkirk and it's a three minute walk to the ground by taking first left into the terrace and the ground is on the left then take the 17.04 X99 Stagecoach Highlands from Halkirk back to Inverness.

Admission

Adults £5 All others £2

Invergordon

Founded: 1910 Capacity: 1,400

Address: Recreation Park, Castle Avenue, Invergordon, IV18 0AZ

Pitch Size: 100x 90 yards Club Nickname: United Year Ground Opened: 1919

Driving Direction



Take the M9/A9 past Inverness till you reach Dalmore junction take the B817 signed for Invergordon and Alness and Dalmore Distillery and at the mini roundabout outside Lidel take a right for Invergordon. Then take the B817 to Invergordon Harbour then take a left into King Street and go straight onto Castle Street the ground is on the left.



The Alternative is to take the A9 to Tormich then turn right then at the industrial estate take a right into Davidson Drive and at Jewson take a left and the ground entrance is 50 yards on the left.





Train to Inverness then take the Stagecoach Highlands X25 or 25 from platform 6 in Inverness Bus Stance then take the train back to Inverness at 16.05 miss that the next bus or train is 19.25 back to Inverness.

Admission

Adults £5 All others £2

Inverness Athletic

Founded: 2016 Capacity: 1,400

Address: Smith Park, Farr Community Hall, Inverarnie, Farr, IV2 6AX

Pitch Size: 100x 90 yards Club Nickname: Athletic Year Ground Opened: 2010

Driving Direction



North

Take the A9/M9 to Fort Augusta Junction then take a right onto the B851 and take this road watch in some parts its single track and as you enter the village take a right and the ground is on the left.

South

Take the A9/M9 to Fort Augusta Junction then take a left onto the B851 then follow the above directions



Public Transport/Walking



Train to Inverness Railway Station then taxi there and back but no public transport on a Saturday and book a return journey or a 7 mile walk from Inverness

Admission

Adults £5 All others £2

Loch Ness AFC

Ground: Canal Park, Bught Road, Inverness, IV3 5SS

Telephone: Nickname:

Ground Capacity:

Founded:

Pitch Size: 100 x 68 yards **Undersoil Heating**: No

Shirt Sponsors: Kit Manufacturer:

First Kit: Shirts, Shorts and socks **Away Kit**: Shirts Shorts Socks

Website: www. Programme: £2



Orkney

Founded: 2012 Capacity: 1,400

Address: The Pickagouy Centre, Muddisdale Road, Kirkwall, Orkney Islands, KW15 1LR

Pitch Size: 100x 90 yards Club Nickname: Athletic

Year Ground Opened: 2000 (Orkney RFC)

Driving Direction



South

Take the A9/M9 to Thurso then before the bridge at the roundabout take the second exit on to the A836 to Gills there take a left and go down to the Harbour the ferry leaves at 9.30 am to St Margaret's Hope in Orkney and it's the 11.50 back on the Sunday.

Then follow the pier road to just outside the village then take a left onto the A961 and take it to Kirkwall just after the road goes left follow it round and at the roundabout take the third exit into New Scarpa Road and at the next roundabout take the first exit and after 300 yards you will see the sign for the Sports Centre then take a left and the pitch is on the right.



Public Transport/Walking



Plane to Kirkwall and from anywhere in Kirkwall it's a ten minute walk if you want to take it by land then it's either the UG2 for Kirkwall and drops you off at the ground.



Train To Inverness then take the Stagecoach Highlands X99 to Scrabster then tale the NL1 to Gills Harbour and the Pentland ferry to St Margaret's Hope and then takes the Stagecoach to Kirkwall its stops outside the ground.



Admission

Adults £5 All others £2

St Duthus

Founded: 1885 Capacity: 800

Address: Links Fields, Off Shore Road, Tain, IV19 1EH

Pitch Size: 100x 90 yards **Club Nickname:** Saints

Year Ground Opened: 1900 (Tain FC)

Driving Direction



Take the M9/A9 to Tain there take a right on to the B9174 then take the first left after Lidel onto Shore Road and at the end take a left and then go straight on and head towards the beach and the ground is on the right after 20 yards.



Public Transport/Walking



Train to Inverness Railway Station then take the Stagecoach Highlands X25 from Inverness Bus Station to Tain Post Office then walk down Tower Street till you come to the park at St Duthus Primary then take a right into Shore Road and at the joiners where the road swings right go straight over the railway bridge and the ground is on the left.

Admission

Adults £5 All others £2

Thurso

Founded: 1998

Capacity: 1,800 (150 Seated)

Address: St Georges, Castletown Road, Thurso, KW14 8HN

Pitch Size: 100x 90 yards

Club Nickname: The Vikings Year Ground Opened: 1998

Driving Direction



Take the A9/M9 to Thurso then before the bridges at the roundabout take the second exit the ground is on the left



Public Transport/Walking



Take the <u>Stagecoach Highlands X99</u> from Inverness to Thurso and it is just over the bridge from the bus stop and on the left and the 19.05 back to Inverness from St Georges Street and get a hotel in Inverness for the homeward journey on a Sunday.

The alternative to Inverness is the 16.42 from the same stop as above but you take the Stagecoach Highlands 277 to John O Groats then take the JG2 to Inverness bus station.

Admission

Adults £5 All others £2

Midland Region Juniors

Arbroath Victoria

Ground - Ogilvy Park, Cairnie Loan, Arbroath, DD11 4HY

Telephone: Nickname:

Ground Capacity:

Founded:

Pitch Size: 100 x 68 yards **Undersoil Heating**: No

Shirt Sponsors: Kit Manufacturer:

First Kit: Shirts, Shorts and socks Away Kit: Shirts Shorts Socks

Website: www.
Programme: £2



Public Transport/Walking

Train to Arbroath Rail then walk out the station turn right on to Keptie Street then walk up about 100yards at take a right into Lochlands Road at the end take a left and first right into St Vigeans Road and at the end turn left then right into Carnie Loan and the ground is on the right this takes 23 minutes to walk.

Blairgowrie

Ground: Davie Park, Ashgrove Road Rattray, Blairgowrie, PH10 7BJ

Telephone: Nickname:

Ground Capacity:

Founded:

Pitch Size: 100 x 68 yards Undersoil Heating: No

Shirt Sponsors: Kit Manufacturer:

First Kit: Shirts, Shorts and socks **Away Kit**: Shirts Shorts Socks

Website: www. Programme: £2



Public Transport/Walking

Train to Perth or Dundee from Perth take the 57 Stagecoach to Boat Brae and from Dundee Rail station walk 5 minutes to the Seagate bus Station and take the 57 to boat Brae in Rattray at the Methodist Church walk down Haugh Road and take second left walk up and the ground is in front of you.

Brechin Victoria

Ground: Victoria Park, Nursery Park off River Street, Brechin DD9 7ES

Telephone: Nickname:

Ground Capacity:

Founded:

Pitch Size: 100 x 68 yards **Undersoil Heating**: No

Shirt Sponsors: Kit Manufacturer:

First Kit: Shirts, Shorts and socks **Away Kit**: Shirts Shorts Socks

Website: www. Programme: £2



Public Transport/Walking

Train to Arbroath then walk out on to Keptie Street and take the 140 to Rivers Street in Brechin then take the first left then first right at the old dairy and follow Nursery Park to the ground.

Broughty Athletic

Ground: Whitton Park, Arbroath Road, Broughty Ferry DD4 8UF

Telephone: Nickname:

Ground Capacity:

Founded:

Pitch Size: 100 x 68 yards **Undersoil Heating**: No

Shirt Sponsors: Kit Manufacturer:

First Kit: Shirts, Shorts and socks **Away Kit**: Shirts Shorts Socks

Website: www.
Programme: £2



Train to Dundee then walk out of the station and take a slight left walk across at the traffic lights and walk down Dock Street then at the hotel take the left fork into Whitehall Avenue walk down to Papa Joes then turn left and walk up Whitehall Street to Primark turn right then first left into Reform Street walk up the hill the bust stop is number 1 outside the church in Albert Square and take the 29 National Express to Sainsbury on Balvodie Road walk down and the ground is 4 minute walk away

Carnoustie Panmure

Ground: Laing Park, Pitskelly Road, Carnoustie, DD7 7QX

Telephone: Nickname:

Ground Capacity:

Founded:

Pitch Size: 100 x 68 yards **Undersoil Heating**: No

Shirt Sponsors: Kit Manufacturer:

First Kit: Shirts, Shorts and socks **Away Kit**: Shirts Shorts Socks

Website: www. Programme: £2



Public Transport/Walking

Train to Carnoustie or if it's the local train Golf Street which is closer. But as most trains go to Carnoustie the walk is walk straight and after a few feet turn left into Church Street the road changes to Barry Road once past the territorial sign take the first right after spar shop into Pitskelly Road the ground is few yards up the road on the right there former ground is on the left

Coupar Angus

Ground - Foxhall Park, Forfar Road, Coupar Angus, PH13 9AN

Telephone: Nickname:

Ground Capacity:

Founded:

Pitch Size: 100 x 68 yards **Undersoil Heating**: No

Shirt Sponsors: Kit Manufacturer:

First Kit: Shirts, Shorts and socks Away Kit: Shirts Shorts Socks

Website: www. Programme: £2

Public Transport/Walking

Train to Perth walk down to the Bus station and take the 57 to Coupar Angus Library on Union Street walk up to the end of the road and take a left walk down to the roundabout then take a right in Forfar Road Foxhall Park is on the right after 100 yards.



Downfield

Ground: Downfield Park, Balgowan Avenue, Dundee, DD3 0JB

Tel.: 01382 810594

Telephone: Nickname:

Ground Capacity:

Founded:

Pitch Size: 100 x 68 yards **Undersoil Heating**: No

Shirt Sponsors: Kit Manufacturer:

First Kit: Shirts, Shorts and socks

Away Kit: Shirts Shorts Socks

Website: www. Programme: £2



Public Transport/Walking

Train to Dundee then walk along to the Nethergate Stop 1 and take the National Express bus to Balgowan Square then walk straight along and the ground is on the right

Dundee East Craigie

Ground: Craigie Park, Old Craigie Road, Dundee, DD4 7HX

Telephone: Nickname:

Ground Capacity:

Founded:

Pitch Size: 100 x 68 yards **Undersoil Heating**: No

Shirt Sponsors: Kit Manufacturer:

First Kit: Shirts, Shorts and socks **Away Kit**: Shirts Shorts Socks

Website: www. Programme: £2



Public Transport/Walking

Train to Dundee then walk five minutes over to the Seagate bus station and take the 73 Stagecoach to Baxter Park Arbroath Road and turn left and walk up past the cemetery and the ground is on the right

Dundee North End

Ground: North End Park, Fairmuir Street, Dundee, DD3 8HU

Tel.: 01382 810166



Public Transport/Walking

Train to Dundee then walk it up to Albert Square and take the 18 to Fairmuir Street on Old Glamis Road and its two minutes to the ground

Dundee St James

Ground: Fairfield Park, Happyhillock Road, Dundee, DD4 8LU

Telephone:

Nickname:

Ground Capacity:

Founded: 1970 (Fintry AFC)
Pitch Size: 100 x 68 yards
Undersoil Heating: No

Shirt Sponsors: Kit Manufacturer:

First Kit: Shirts, Shorts and socks **Away Kit**: Shirts Shorts Socks

Website: www. Programme: £2



Public Transport/Walking

Train to Dundee Railway Station and then walk over to High Street Stop 1 and take the Xplore 17 Dundee to Pittekero on Happyhillock Road and Bridgend Road then walk up the road and take the first left and follow the path round to the ground

Dundee Violet

Ground: Glenesk Park, Balfield Road, Dundee, DD3 6AG

Telephone: Nickname:

Ground Capacity:

Founded:

Pitch Size: 100 x 68 yards Undersoil Heating: No

Shirt Sponsors: Kit Manufacturer:

First Kit: Shirts, Shorts and socks **Away Kit**: Shirts Shorts Socks

Website: www. Programme: £2



Andy B

Public Transport/Walking

Train to Dundee then walk over to Whitehall Street stop 1 and take the 28 National Express to Ancrum Road on Logie Street walk up the hill cross the road and walk up Loons Road to Arnold Clark then turn left and walk up to the ground which is on the right.

Forfar United

Ground: Guthrie Park, Lochside Road, Forfar, DD8 3JD

Telephone: Nickname:

Ground Capacity:

Founded:

Pitch Size: 100 x 68 yards **Undersoil Heating**: No

Shirt Sponsors: Kit Manufacturer:

First Kit: Shirts, Shorts and socks **Away Kit**: Shirts Shorts Socks

Website: www. Programme: £2

Public Transport/Walking

Train to Dundee then walk 10 minutes over to Commercial Street stop 3 and take the 20 to Forfar Cross the West End Bar walk and turn right down Craig o' Loch Road past the West End Ground and walk straight on at the bend in the road at Aldi walk straight on by taking a slight left at the end of the road there is a white cottage turn left down Lochside Road Guthrie Park is 100yards on the left



Forfar West End

Ground: Strathmore Park, Craig o' Loch Road, Forfar, DD8 1BT

Tel.: 01307 462935

Telephone: Nickname:

Ground Capacity:

Founded:

Pitch Size: 100 x 68 yards Undersoil Heating: No

Shirt Sponsors: Kit Manufacturer:

First Kit: Shirts, Shorts and socks **Away Kit**: Shirts Shorts Socks

Website: www. Programme: £2

Public Transport/Walking

Train to Dundee then walk 10 minutes over to Commercial Street stop 3 and take the 20 to Forfar Cross the West End Bar walk and turn right down Craig o' Loch Road the ground is on the left just after Strathmore Mineral Waters



Kev Candy

Kirriemuir Thistle

Ground: Westview Park, Southmuir, Kirriemuir, DD8 5LG

Tel.: 01575 572722

Telephone: Nickname:

Ground Capacity:

Founded:

Pitch Size: 100 x 68 yards **Undersoil Heating**: No

Shirt Sponsors: Kit Manufacturer:

First Kit: Shirts, Shorts and socks **Away Kit**: Shirts Shorts Socks

Website: www. Programme: £2

Public Transport/Walking

Train to Dundee walk out of the station and take a slight left walk across at the traffic lights and walk down Dock Street then at the hotel take the left fork into Whitehall Avenue walk down to Papa Joes then turn left and walk up to Primark there turn right and walk through the prescient passed the Caird Hall and at optical express take a slight left into Murraygate then take the first right into Commercial Street and walk up to Stop 3 and take the 20 to Spar on Lindsay Street walk down to the auto sales and take a left the ground is on the left



Letham

Ground: 7 Acres, Newhouse Road, Perth, PH1 2JB

Telephone: Nickname:

Ground Capacity:

Founded:

Pitch Size: 100 x 68 yards **Undersoil Heating**: No

Shirt Sponsors: Kit Manufacturer:

First Kit: Shirts, Shorts and socks **Away Kit**: Shirts Shorts Socks

Website: www. Programme: £2



Train to **Perth Railway Station** then walk over to Rose Crescent and Western Road and take the Letham Circular **1 Stagecoach East of Scotland** bus to the Pavilion on Newhouse Road and the ground is in front of you

Lochee Harp

Ground: Beechwood Park, Kings Cross Road, Lochee Dundee, DD2 3PT

Telephone: Nickname:

Ground Capacity:

Founded:

Pitch Size: 100 x 68 yards **Undersoil Heating**: No

Shirt Sponsors: Kit Manufacturer:

First Kit: Shirts, Shorts and socks Away Kit: Shirts Shorts Socks

Website: www. Programme: £2

Public Transport/Walking

Train to Dundee then walk out of the station and take a slight left walk across at the traffic lights and walk down Dock Street then at the hotel take the left fork into Whitehall Avenue walk down to Papa Joes then turn left and walk up Whitehall Street to Primark and then turn left and walk down to Stop 1 Nethergate across from Steeple church then take the 1A or 1b to Dundee Audi on Kings Cross Road then walk up the hill and there is green building on the left the ground is behind this



Lochee United

Ground: Thomson Park, Napier Drive, Lochee, Dundee, DD2 2SJ

Telephone: Nickname:

Ground Capacity:

Founded:

Pitch Size: 100 x 68 yards **Undersoil Heating**: No

Shirt Sponsors: Kit Manufacturer:

First Kit: Shirts, Shorts and socks **Away Kit**: Shirts Shorts Socks

Website: www. Programme: £2



Public Transport/Walking

Train to Dundee then walk out of the station and take a slight left walk across at the traffic lights and walk down Dock Street then at the hotel take the left fork into Whitehall Avenue walk down to Papa Joes then turn left and walk up Whitehall Street to Primark and then turn right and walk down Union Street on Nethergate and take the National Express 28 to George Street on Liff Road cross the road and take the first right into Quarry Side then take the first left into Langshaw Drive after a steep hill then first left into Napier the ground is on the left just before the school

Scone Thistle

Ground -Robert Douglas Memorial Ground, Stormont Road, Scone

Telephone: Nickname:

Ground Capacity:

Founded:

Pitch Size: 100 x 68 yards **Undersoil Heating**: No

Shirt Sponsors: Kit Manufacturer:

First Kit: Shirts, Shorts and socks **Away Kit**: Shirts Shorts Socks

Website: www. Programme: £2



Public Transport/Walking

Train to Perth and walk down to opposite Bank of Scotland on South Street and take the 7 bus to New Scone, at Greystanes on Sandy Road and the ground is one minute from the bus stop

Tayport

Ground - Canniepart, Shanwell Road, Tayport DD6 9DX

Telephone: Nickname:

Ground Capacity:

Founded:

Pitch Size: 100 x 68 yards **Undersoil Heating**: No

Shirt Sponsors: Kit Manufacturer:

First Kit: Shirts, Shorts and socks **Away Kit**: Shirts Shorts Socks

Website: www.

Programme: £2



Public Transport/Walking

You can either take a train to Cupar or Dundee from Cupar Rail the 42 bus will take you with 5 minutes of the ground, From Dundee Seagate bus Station take the 42 bus to Tayport and its a 6 minute walk from the bus top to Canniepart.

North Region Juniors

Superleague

Aberdeen East End

Ground - New Advocates Park, Golf Road, Aberdeen, AB24 1RG

Telephone: 01224 276977

Telephone: Nickname:

Ground Capacity:

Founded:

Pitch Size: 100 x 68 yards **Undersoil Heating**: No

Shirt Sponsors: Kit Manufacturer:

First Kit: Shirts, Shorts and socks

Away Kit: Shirts Shorts Socks

Website: www. Programme: £2

Public Transport/Walking

Train to Aberdeen Rail Station walk up to Union Street and take the bus to King Street and Regents walk cross over the road walk up past the flats and turn left into Golf Road and then the ground on your right.



Banchory St Ternan

Ground: Milton Park, Crathes by Banchory, AB31 5QH

Telephone: Nickname:

Ground Capacity:

Founded:

Pitch Size: 100 x 68 yards **Undersoil Heating**: No

Shirt Sponsors: Kit Manufacturer:

First Kit: Shirts, Shorts and socks **Away Kit**: Shirts Shorts Socks

Website: www. Programme: £2

Public Transport/Walking

Train to Aberdeen then walk out of the station turn left then turn right at the lights into College Road walk up to Union Street and turn left then walk up to the bus stop outside Game station and take the 202 Stagecoach Bus to the Milton Restaurant in Crathes then walk across the road and walk back 100feet and take the road on the left follow it round under the bridge and the ground is in front of you. Bus goes hear every 20 minutes.



Banks O Dee

Ground: Spain Park, Abbotswell Road, Aberdeen, AB12 3AB

Telephone: Nickname:

Ground Capacity:

Founded:

Pitch Size: 100 x 68 yards **Undersoil Heating**: No

Shirt Sponsors: Kit Manufacturer:

First Kit: Shirts, Shorts and socks **Away Kit**: Shirts Shorts Socks

Website: www. Programme: £2



Public Transport/Walking

Train to Aberdeen walk across Guild Street turn right down to Ladbrokes and take the 3 first Aberdeen to Wellington Road opposite Halfords then walk up over the railway bridge then

cross over and take a right into Abbotswell Road walk down till you see the sign for Spain Park and follow the path down to the ground.

Bridge of Don Thistle

Ground: Aberdeen Sports Village, Linksfield Road, Aberdeen, AB24 5RU

Telephone: Nickname:

Ground Capacity:


Founded:

Pitch Size: 100 x 68 yards **Undersoil Heating**: No

Shirt Sponsors: Kit Manufacturer:

First Kit: Shirts, Shorts and socks **Away Kit**: Shirts Shorts Socks

Website: www. Programme: £2



Public Transport/Walking

Train to Aberdeen walk over to Stance 11 at Aberdeen Bus Station and take the Stagecoach North 1 or X63 to University Road on Kings Road cross the road and take the first left the ground is on the left

Colony Park Juniors

Ground: Colony Park, Harlaw Road, Inverurie AB51 4FH



Train to Inverurie walk up Station Road, then on to Burns Lane and take a right, walk through the shops and take the second right into Constitutional Road at the Post Office walk up to the roundabout at Tesco go straight on up the small hill the ground is on the right about 400 yards up the road

Culter JFC

Ground: Crombie Park, Malcolm Road, Peterculter, AB14 0XB

Tel.: 01224 735727

Public Transport/Walking

Train to Aberdeen walk out of the station and turn left and walk up to the lights cross over and turn right into College and walk up to Union Street then turn left and walk up to the bus stop outside Game Station and then take the 19 to Malcolm Road at no 85 then walk up the road and take the second left and the ground is on the left.



Deveronside

Ground: Canal Park, Bridge Road, Banff AB45 1HD Telephone - 01261-812769



Public Transport/Walking

Train to Aberdeen then the 305 Stagecoach Bluebirds to Water Lane in Banff then it's a 1 minute walk down to the ground

Dyce

Ground: Ian Mair Park, Dyce Drive, Dyce AB21



Public Transport/Walking

Train to Dyce then turn right and walk down Inverurie road or take the bridge over to Aberdeen Airport and go through into the industrial estate then turn right and the ground is four minutes away.

Ellon United

Ground: The Meadows, Meadows Way, Ellon, AB41 9QJ

Tel.: 01358 725162



Public Transport/Walking

Train to Aberdeen walk over to Bus station stance 12 and take the 268 Stagecoach Bluebird to Balmoral Avenue on Castle Road they walk across the road turn right into Meadows Way and follow the road round to the ground or you can walk along the A920 and watch the match from the road.

Hall Russell United

Ground - Denmore Park, Bridge of Don, Aberdeen, AB23 8JW



Public Transport/Walking

Train to Aberdeen then walk over to the bus station and take the 291 Stagecoach Bluebird to Denmore Road get of just before CAT at Hermes ground and walk across the truck park round the path to the ground past Hermes FC and through the tress to the ground there are only 10 yards between grounds

Hermes

Ground: Lochside Park, Bridge of Don, Aberdeen, AB23 8JW



Public Transport/Walking

Train to Aberdeen then walk over to the bus station and take the 291 Stagecoach Bluebird to Denmore Road get of just before CAT at Hermes ground and walk across the truck park down the the path to the ground

Maud

Ground: Pleasure Park, Deer Road West in Village of Maud, AB42 4NG

Tel.: 01771 613259



Public Transport/Walking

Train to Aberdeen then walk over to Stance 11 in the bus station and take the 267 to Bridge of don on Ellon Road at No 63 and then take the 251Kiniel coaches to Henry Street on Station Road it is a seven minute walk to the ground on the right

Montrose Roselea

Ground: Broomfield Park, Broomfield Road, Montrose, DD10 8TZ



Public Transport/Walking

Train to Montrose head straight on at Roundabout passing Shell Garage then follow relief Road to left. Cross Roundabout then pass Somerfield Store on left, Take left at next Roundabout and continue following relief road. At next Roundabout take right Continue passing Lidel Store on left hand side. Turn left at traffic lights and then first right onto Broomfield Road the ground is a few yards down the road

Nairn St Ninian

Ground: Showfield, Lodgehill Road, Nairn, IV12 4QL



Public Transport/Walking

Train to Nairn then turn left and walk up Chattan Drive at the top walk across the park to the ground.

Division One

Aberdeen University

Ground: Hillhead Centre, Don Street, Aberdeen, AB24 1XR

Telephone: Nickname:

Ground Capacity:

Founded:

Pitch Size: 100 x 68 yards **Undersoil Heating**: No

Shirt Sponsors: Kit Manufacturer:

First Kit: Shirts, Shorts and socks **Away Kit**: Shirts Shorts Socks

Website: www.
Programme: £2



Driving to the Ground

Take the A90 and follow the signs for the town centre, then go down Union Street to the east end turn left into King Street following the road northwards for around a mile, then continue over junction with St. Machar Drive and School Road, taking fourth turning on the left into Don Street following signs for Hillhead Halls of Residence, after a few hundred yards the entrance will be visible on the right hand side.

Train to Aberdeen Railway Station then walk over to the bus station and take the either First Aberdeen 1 bus or Stagecoach North X68 to Seaton Place on King Street and then walk up King Street then turning on the left into Don Street following signs for Hillhead Halls of Residence, after a few hundred yards the entrance will be visible on the right hand side.

Buchanhaven Hearts

Ground - Raemoss Park, Victoria Road, Peterhead, AB42 1UB

Tel.: 01779 471064

Nickname:

Ground Capacity:

Founded:

Pitch Size: 100 x 68 yards **Undersoil Heating**: No

Shirt Sponsors: Kit Manufacturer:

First Kit: Shirts, Shorts and socks Away Kit: Shirts Shorts Socks

Website: www. Programme: £2



Public Transport/Walking

Train to Aberdeen walk over to stance 11 and take the 260 Stagecoach bus to Peterhead Bus stance walk out on to Windmill Road walk straight on at the junction then turn right into Victoria Street the ground is on the right

Dufftown

Ground: Westburn Park, Hill Street, AB55 4AW



Train to Elgin then walk three minutes to the Lach Hotel and take the 336 Bluebird to Hill Street in Dufftown and walk 3 minutes up to the ground.

Fraserburgh United

Ground: College Park, Henderson Road, Fraserburgh AB43 9GA

Public Transport/Walking

Train to Aberdeen then take the 267 Stagecoach Bluebird to Buchan Road on Strichen Road walk back a few yards turn right up Buchanan Road and take the fourth right into To Provost Noble Avenue the first right the ground is at the College a few yards on the left the pitch is opposite the college



Longside

Ground: Davidson Park, Off Station Road, Longside, AB42 4GR

Tel.: 01779 821789



Public Transport/Walking

Train to Aberdeen then walk over to the bus station and take the 267 Stagecoach Bus to Mintlaw Interchange and then take the 286 Stagecoach Bluebird to Longside Main Street and its 2 minute walk to the ground

Stonehaven

Ground: Glenbury Park, Cowie Bridge Path Stonehaven, AB39 3LA



Public Transport/Walking

Train to Stonehaven then walk down to the end of the road turn left and walk down to the town centre and turn left just before the bridge over the river take a left and walk up the lower road of two this will take you to the ground

Stoneywood Parkvale

Ground: Market Street, Dyce, Aberdeen, AB21 9JE



Public Transport/Walking

Train to Dyce then walk out onto the main road and turn right and walk down the road through the roundabout till you get to the Woodend bar then at the lights turn right and then walk straight to the top and the new ground is on the left beside the new houses.

The alternative is take the train to Aberdeen and walk out of the station turn left, then walk up to the lights and turn right into Bridge Street when you get to Union Street, then turn right walk straight up to phones 4U in Union Street and cross the road take the 21A to the Woodend Bar and follow the directions above.

Sunnybank

Ground: Heathryfold Park, Heathryfold Circle, Aberdeen, AB16 7DS

Tel.: 01224 696309



Public Transport/Walking

Train to Aberdeen walk out on to guild Street turn left walk up the hill to the lights and walk up college Street till you get to Union Street cross over and turn left walk down to Boss shop and take the 23 First Bus Aberdeen to Heathryfold, Provost Rust Drive, W-bound and cross the road and walk through the park to the ground. You can also take the First bus 12 from College Street to the same stop on Provost Rust Drive

Division Two

Buckie Rovers

Ground: Merson Park, Barrhill Road, Buckie, AB56 1DR

Public Transport/Walking

Train to Keith then get the 12.30 309 Deveron Coaches straight to Buckie and get off at Shanks Lane, At no 7 walk straight on into West Church Street and follow it on till you get to the sign for Buckpool Golf Course and take a right at walk past the football field and then beside the club house is Merson Park.



Coming back unless you wish to wait till 5.30 walk over to back to opposite where you go the bus and take the 309 back to Keith miss that and you will have to take the 315 Stagecoach bluebird to Fochabers then walk across the road and take the 10 Stagecoach to the centre of Keith and walk 11 minutes to the railway station.

Burghead Thistle

Ground: Forrest Park, St Aethans Road Burghead IV30 5YR



Public Transport/Walking

Train to Elgin rail station then turn right a walk over to the Lach Moray hotel and get the 331 stagecoach to the ground the bus only runs every hour to Burghead and get the bus at 55 minutes past the hour back to Elgin or you will be stuck there for another hour

Cruden Bay

Ground: Watson Park, Station Road Cruden Bay, AB42 OPJ



Take the 263 Stagecoach bus from stance 11 at Aberdeen Bus depot and take it to Aulton Road and the pitch is a three minute walk from their past the first house and then turn right walk up the lane the bowling club is in front of you and the ground is to the left.

Forres Thistle

Ground: Logie Park, West Pilmuir Road, Forres, IV36 1PH

Public Transport/Walking

Train Forres walk out and turn right and walk down to the roundabout take the first left into Nairn Road then first right into Ramflat Road and at the end take a right into Pilmuir Road then first Left into West Pilmuir Road at the Riversea Lounge walk down the road round the bend and the ground is just past the cottages on the right you cannot use this route for the car as the road is blocked off at the ground.



Glentanar

Ground: Woodside Sports Complex, Station Road, Woodside, Aberdeen, AB24 2UL Tel.: 01224 276141



Public Transport/Walking

Train to Aberdeen then walk over to the bus station and take the Stagecoach Bluebird 325 to Woodside Great Northern Road walk back a few yard and cross the road walk down Station Road (this is a busy road so watch yourself) walk down the hill follow the road to the railway bridge then take a second left and walk down the lane the ground is grove of tree about 200yards on the right if you pass the substation retreat and take the first on the left

Islavale

Ground: Simpson Park, Westerton Road, Keith AB55 5EP



Public Transport/Walking

Train to Keith walk down Station Path and turn left on to Seafield Avenue follow this down to the end past Strathisla Distillery and take a slight left into Church Street follow the road past the churches on the right and round at the garage take the first left past the Tesco entrance walk up Bakers Lane walk straight onto Westerton Road at the top of the road take a slight left right walk up through the car park and the ground is in front of you

New Elgin

Ground: Pinefield, 8 Perimeter Road, Elgin, IV30 6AE

Ground: Telephone: Nickname:

Ground Capacity:

Founded:

Pitch Size: 100 x 68 yards **Undersoil Heating**: No

Shirt Sponsors: Kit Manufacturer:

First Kit: Shirts, Shorts and socks **Away Kit**: Shirts Shorts Socks

Website: www. Programme: £2



Train to Elgin then walk out on to Station road turn left walk up to the roundabout and walk straight on into Victoria Street walk down to the next roundabout and turn right onto East Road walk down to petrol Station and then take the path to Pinefield New Elgin ground is the second one beside United Ground. You can have a bite to eat at Burger Kings on the East Road

Newmachar United

Ground: Charlie Gordon Park, Kingseat Road Newmachar AB21 0QD

Ground: Telephone: Nickname:

Ground Capacity:

Founded:

Pitch Size: 100 x 68 yards **Undersoil Heating**: No

Shirt Sponsors: Kit Manufacturer:

First Kit: Shirts, Shorts and socks **Away Kit**: Shirts Shorts Socks

Website: www. Programme: £2



Train to Aberdeen walk over to the bus stance and take the 325 to Newmachar Hotel and walk up and take a left walk down a few yards then take the first left the ground is in front of you

Rothie Rovers

Ground: The Greens, Forgue Road, Rothienorman, AB51 8UE

Telephone: Nickname:

Ground Capacity:

Founded:

Pitch Size: 100 x 68 yards **Undersoil Heating**: No

Shirt Sponsors: Kit Manufacturer:

First Kit: Shirts, Shorts and socks **Away Kit**: Shirts Shorts Socks

Website: www. Programme: £2

Driving Directions

Take the A96 to Inverurie and then take the signpost for and at the roundabout at the Gordon Highlander pub take the sign for the B9101 into North Street and follow it to the next roundabout and take the third exit for Olderman and follow the road to Rothienorman with The ground is situated at the southern end of Rothienorman on the right hand side



Public Transport/Walking

Train to Inverurie Railway Station the taxi to the ground

Spey Valley United

Ground: Cromdale, Grantown-on-Spey, PH26 3QW

Telephone: Nickname:

Ground Capacity:

Founded:

Pitch Size: 100 x 68 yards **Undersoil Heating**: No

Shirt Sponsors: Kit Manufacturer:

First Kit: Shirts, Shorts and socks **Away Kit**: Shirts Shorts Socks

Website: www. Programme: £2



Public Transport/Walking

Train to Aviemore then take the 33 Stagecoach to Kirk Road in Cromdale and walk along the A95 and the ground is on the right.

Whitehills

Ground: School Park, Loch Street, Whitehills AB45 1LT

Telephone: Nickname:

Ground Capacity:

Founded:

Pitch Size: 100 x 68 yards **Undersoil Heating**: No

Shirt Sponsors: Kit Manufacturer:

First Kit: Shirts, Shorts and socks **Away Kit**: Shirts Shorts Socks

Website: www. Programme: £2



Public Transport/Walking

Train to Dyce then walk out on to the main road and take the 306 Stagecoach Bluebird bus to School Road on Loch Street it drops you outside the ground which is on your left